

Walnut Ridge – Missouri State Line (Future I-57)

Project 100512, Clay, Greene, Lawrence, and Randolph Counties





Location Public Hearings and Draft Environmental Impact Statement December 13-15, 2022

Presentation Overview



Project Overview and Purpose



Meeting Dates and Comment Period

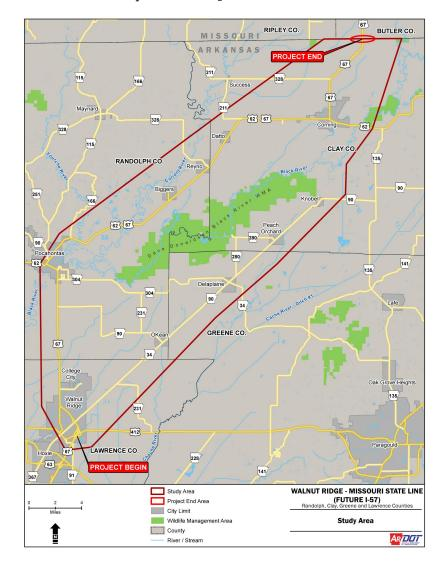


Contact the Project Team

Walnut Ridge - Missouri State Line (Future I-57) Purpose

Improve safety, mobility, and connectivity

- Bridge the gap in the highway system linkage
- Construct a reliable transportation infrastructure
 - Support economic development
 - Enhance resiliency to extreme weather events



Draft Environmental Impact Statement

The Federal Highway Administration (FHWA) has approved the Draft Environmental Impact Statement (DEIS) for public distribution.

- Promotes informed decision making
- Develops transportation solutions to improve mobility and economic development
- The DEIS is available for review at:
 - Corning Public Library
 - Randolph County Library
 - Greene County Library
 - Lawrence County Library

Online at Future57.TransportationPlanroom.com

ARDOT Job 100512

WALNUT RIDGE — MISSOURI STATE LINE (FUTURE I-57)

CLAY, GREENE, LAWRENCE, & RANDOLPH COUNTIES

Draft Environmental Impact Statement



September 2022

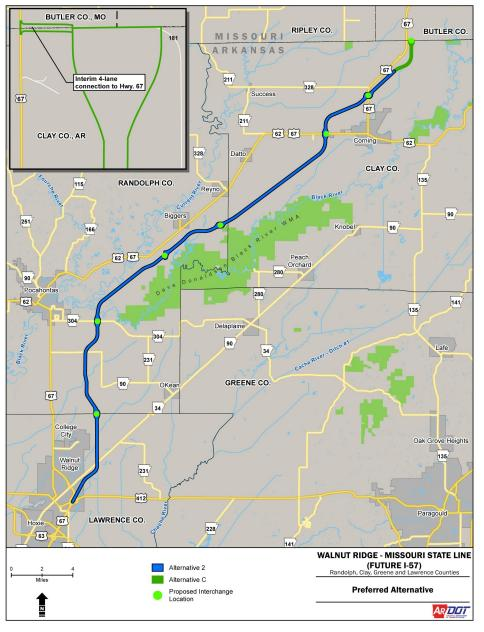






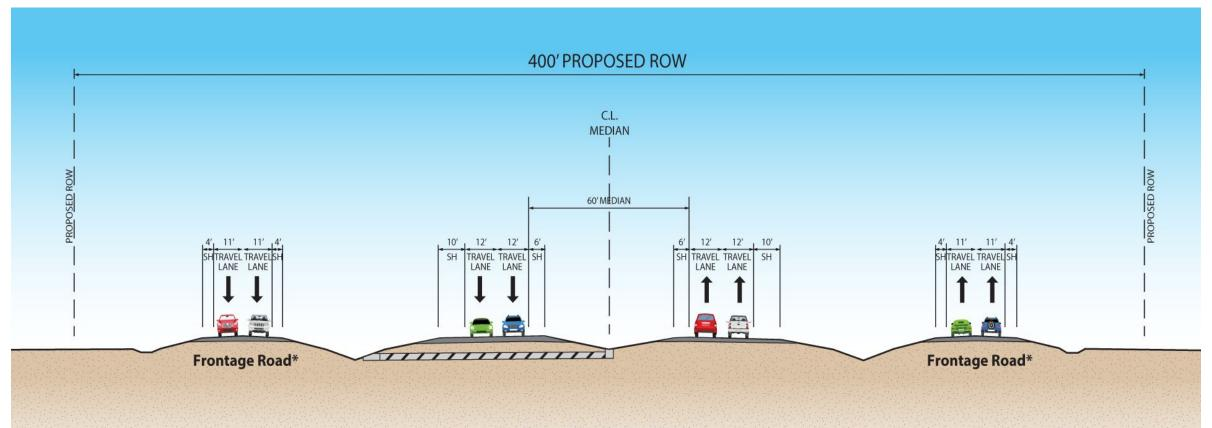
Preferred Alternative

- Present Preferred Alternative
 - The DEIS used a screening process to narrow the Preliminary Range of Alternatives to a smaller set of alternatives
 - The DEIS studied the alternatives in greater detail
 - The DEIS identified the Preferred Alternative
- Solicit comment on the DEIS
- Preferred Alternative
 - Combination of Alternative 2 and Alternative C
 - Begins at the Hwy. 67/412 interchange at Walnut Ridge
 - Terminates north of Corning at the Missouri Connector
 - Primarily located between Hwy. 67 and the Dave Donaldson Black River Wildlife Management Area (WMA)





Typical Section



TYPICAL SECTION MAIN LANES & FRONTAGE ROADS

*Anticipated typical section with frontage roads if future studies determine frontage roads are required.



Meeting Dates

- Tuesday, December 13, 2022, 4-7p.m.
 Williams Baptist University, (Moody Room), 22 McClellan Dr., Walnut Ridge, Arkansas
- Wednesday, December 14, 2022, 4-7p.m.
 Pocahontas Community Center, 300 Geneva Dr., Pocahontas, Arkansas
- Thursday, December 15, 2022, 4-7p.m.
 M.B. Ainley Community Center, (Banquet Room), 536 E. Elm St., Corning, Arkansas

November 2022 December 2022 January 2023

S

10

17

24

31

9

16

23

30

S	M	T	W	Т	F	S	S	M	Т	W	Т
		1	2	3	4	5					1
6	7	8	9	10	11	12	4	5	6	7	8
13	14	15	16	17	18	19	11	12	13	14	15
20	21	22	23	24	25	26	18	19	20	21	22
27	28	29	30				25	26	27	28	29

S	М	Т	W	Т	F	S
1	2	3	4	5	6	7
8	9	10	11	12	13	14
15	16	17	18	19	20	21
22	23	24	25	26	27	28
29	30	31				

Project Information and Comment Period

 Sunday, November 13 through Tuesday, January 24, 2023

November 2022	December 2022	January 2023
---------------	---------------	--------------

S	M	Т	W	Т	F	S
		1	2	3	4	5
6	7	8	9	10	11	12
13	14	15	16	17	18	19
20	21	22	23	24	25	26
27	28	29	30			

S	M	Т	W	Т	F	S
				1	2	3
4	5	6	7	8	9	10
11	12	13	14	15	16	17
18	19	20	21	22	23	24
25	26	27	28	29	30	31

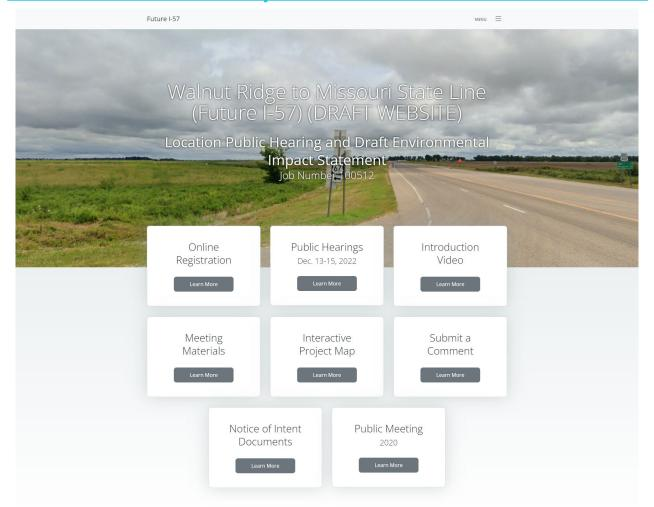
S	M	Т	W	T	F	S
1	2	3	4	5	6	7
8	9	10	11	12	13	14
15	16	17	18	19	20	21
22	23	24	25	26	27	28
29	30	31				

Comment Forms and Additional Resources

Submit comments by

- Mail
- Email
- Online Form
- Phone

Future57.TransportationPlanroom.com





Contact Us



Email: PublicInvolvement@GarverUSA.com



Phone: 501-823-0730



Mail: Garver

Attn: Caitlin Hetzel

4701 Northshore Drive

North Little Rock, AR 72118



Thank you for your participation!

